

Analysis of Long-term Fire Dynamics and Impacts in the Amazon Using Integrated Multi-source Fire Observations

Wilfrid Schroeder¹, Ivan Csiszar², Karla Longo³, Saulo Freitas³, Christopher Schmidt⁴, Alberto Setzer³, Jeffrey Morisette⁵, Elaine Prins⁶, Jason Brunner⁴ ¹ University of Maryland - College Park, MD (<u>utilitie achimeterilitionan acu</u>); ² NOAA/NESDIS Center for Satellite Applications and Research, Camp Springs, MD ² National Institute for Space Research (INPE), Salo José dos Campos, Brasit, "Cooperative institute for Meteorological Satellite Studies – UW, Madison, WI ³ USIS Fort Collins Science Center, Fort Collins, CC, "Independent Consultant

Fraction of Observations Obscured by Clouds



Biomass burning is a major factor contributing to land use and land cover change globally and in particular in South America and the Amazon region. Space-borne sensors provide studies of fire activity has been limited due to variations within and among existing systems. In this study, which is part of the LBA-Eco Phase III experiment, we developed methods to allow multi-year analyses of fire dynamics and impacts with a focus in Amazonia. The proposed research aimed to create a standardized fire data record for Amazonia derived from multiple satellite sensors and to apply the resulting data set for the quantification of fire impacts in the region. Here we present some of the results from this project including: (i) the analyses of biomass burning in Amazonia using multi-sensor data (ASTER, ETM+, MODIS, GOES), (ii) the development of an improved active fire detection product to run on geostationary imagery providing additional information to help the interpretation of the fire data, (iii) the production of a longer term active fire time series for Amazonia as a result of the reprocessing of 10+ years of 30-min GOES imager 4km data using the refined fire detection product algorithm, and (iv) the production of baseline biomass burning emission estimates for South America using the new fire data record.






tree cover However a large majority of the false alarms were found coincident with fresh burn scars from previous fires. Overall fire-unrelated false alarm rates was only ~2%.

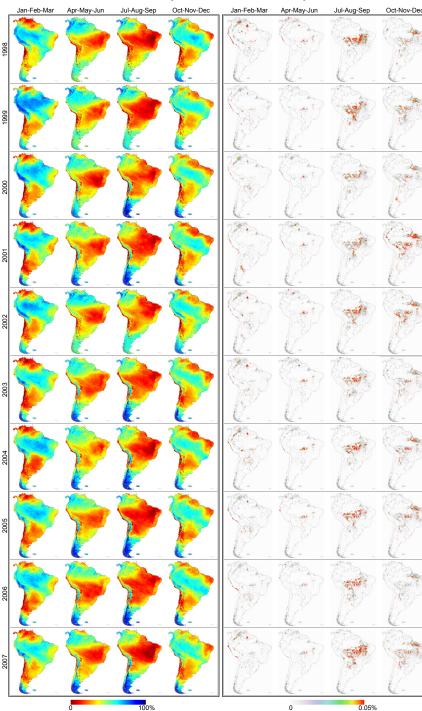
Figure 1. ASTEC scene (RGB lands 8-3-10) sequented on 07 Aug 2004 400/TUC oncentre Make Colono Jaho In Baca (21115 SDF44). Note: https://actin. no.colono.prof.bace.vogetation in green.burn.scene in dark bale. File grid regrestents he concident MDDE Intern norming pate flogation. How here registred indicates a fre detection. Coarse grid represents the coincident GDES 4km norminal pixel flogatings.

MODIS and GOES fire characterization (temperature&area (GOES only), and radiative power) was evaluated using ASTER, ETM+ and ground reference data [3]. Fire temperature and area estimated using GOES data were only poorty correlated with our reference data suggesting large and variable errors. Fire radiative power (FRP) data derived from MODIS and GOES were found to respond to different vegetation conditions (Fig 2), although the pixel level FRP data calculated from those two instruments were found to be rather poorly correlated

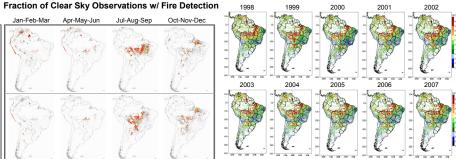


An improved Wildfire Automated Biomass Burning Algorithm has been developed. The new version 6.5 incorporates a mask which resembles the MODIS Fire and Thermal Anomalies product, including discrimination between water, cloud and clear sky land surface pixels, blockout zones, etc. (Fig.3). Additional fire characterization information (fire radiative power has also been added to WF_ABBA v6.5. The new algorithm was used to reprocess the entire archive of 30min GOES East data from 1997-2007 (Fig 4).



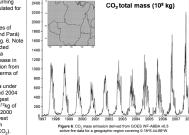


100% 0 Figure 4: Fraction of GOES imager observations obscured by clouds (left panel), and fraction of clear sky o (right panel) calculated for each trimester during the 1998-2007 period. bservations with fire detection



Baseline biomass burning emissions were derived for 1997-2007 using the Coupled Aerosol and Tracer Transport model to the Brazilian developments on the Regional Atmospheric Modeling System (CATT-BRAMS) [4, 5](Fig 5). The model used 30min GOES imager active fire data for South America. During the period above, a total of 16.3million 4km pixels were classified as fire by the WF-ABBA version 6.5 fire algorithm (ranging from low to high probability fires). The two most active fire years in South America corresponded to 1998 and 2007, each showing approximately 1.8million (2007 having only 15,000 fewer fires than observed during 1998). On the other end, 2006 was the least active fire year in South America with a total of 1.2million fire pixels.





Conclusions

This poster summarizes some of the analyses performed and makes public some of the longer term vegetation fire data sets produced as part of the NASA funded LBA-Phase III LC-35 research project entitled "Analyses of long-term fire dynamics and impacts in the Amazon using integrated multi-source fire observations". As part of this project, multi-sensor active fire and emissions data were analyzed/produced for South America, focusing on the Amazon region

Using reference active data available primarily from coincident/near-coincident higher spatial resolution ASTER and ETM+ imagery, we quantified and compared the performance of the Fire and Thermal Anomalies product (MOD14) derived from MODIS/Terra, and the Wildfire Automated Biomass Burning Algorithm (WF-ABBA) product derived from GOES/East imager. Large differences in probability of detection between MOD14 and WF-ABBA could be explained by the difference in spatial resolution of each satellite instrument, whereas false alarm rates were much more comparable (similar algorithm design helped explain false alarm rates in this case). Problem areas showing higher false alarm rates were spatially coincident with major deforestation sites, in particular across Mato Grosso state. It is worth mentioning though, that the majority of false alarms in those areas were associated with fresh burn scars and therefore may provide evidence of previous fire activity. Fire-unrelated commission error was small, representing less than 2% of all MODIS and GOES detections observed at ~1030am. Nighttime data showed no false alarm and therefore can be used to assist/support the interpretation of daytime data. The relationship between MODIS and GOES active fire products is being explored to build a modified active fire data base for South America designed to improve fire detection rates and reduce false alarms.

The biomass burning data emissions shown in Figs. 5&6 was derived solely from the original WF-ABBA version 6.5 product and therefore represents our baseline emissions for South America. An alternative emissions inventory is being produced using the enhanced fire information derived from MODIS and GOES data. This new fire & emissions data is expected to be released by summer of 2010.

The data sets resulting from this study are being gradually transferred to the main LBA science data repository for further archival at Oak Ridge National Laboratory. Interested fire data users are encouraged to check the LBA-Phase III LC-36 investigation profile [6] or to contact the authors directly to gain access to the fire data produced

Funding for this work was provided through NASA's Phase III Large-scale Biosphere-Atmosphere Experiment in Amazonia (LBA).

Csiszar, I., and W. Schroeder. Short-term observations of the ETM+ and ASTER imagery in the Amazon: Implications for actif Earth Observations and Remote Sensing, 1(4), 248-253, 2008. vations of the temporal development of active fires from consecutive same-day tions for active fire product validation. *IEEE Journal of Selected Topics in Applied*

[2] Schroeder, W., E. Prins, L. Giglio, I. Csiszar, C. Schmidt, J. Morisette, and D. Morton. Validation of GOES and MODIS active fire detection products using ASTER and ETM+ data. Remote Sensing of Environment, 112, 2711-2726, 2008

[3] Schroeder, W., Csiszar, I., L. Giglio, and C. Schmidt. On the use of fire radiative power, area and temperature estimates to characterize biomass burning via moderate-to-coarse spatial resolution remote sensing data. Journal of Geophysical Researcher (2019) 2019

(4) Freitas, S., K. Longo, M. Silva Dias, P. Silva Dias, R. Chatfield, E. Prins, P. Artaxo, G. Grell and F. Recuero. Monitoring the transport of biomass burning emissions in South America. Environmental Fluid Mechanics. DOI: 10.1007/s10852-005-0243-7. 5 (1-2) transport of biomas p. 135 - 167, 2005

[5] Longo, K., S. R. Freitas, A. Setzer, E. Prins, P. Artaxo, and M. Andreae. The Coupled Aerosol and Tracer Transport model to the Brazilian developments on the Regional Amospheric Modeling System (CATT-BRAMS). Part 2: Model sensitivity to the biomass burning inventiones. Atmos: Chem. Phys. Discuss. 38(3):16495, 2007. (6) LBA-Phase III LC-35 investigation profile URL: http://www.lbaeco.org/cgi-bin/web/investigations/inv_pgp.pl?pgid=3708