

# **Fisheries and Climate Toolkit** Supporting climate-ready, resilient and sustainable fisheries

https://fisheriesclimatetoolkit.sdsu.edu/

Becca Lewison (SDSU) and Cam Braun (WHOI)

















### A Eco-Informatic Tool for Fisheries Sustainability

### What is EcoCast?

EcoCast is a fisheries sustainability tool that helps fishers and managers evaluate how to allocate fishing effort to optimize the sustainable harvest of target fish while minimizing bycatch of protected or threatened animals.

#### View details »

### Finding a good place to fish

The EcoCast Product combines the predicted distributions of target catch species and bycatch species into a single map that suggests better and poorer locations to fish off the US West Coast.

View the map »

#### Scenario analysis

EcoCast Explorer gives users an opportunity to run scenario analyses to explore how the EcoCast product works. Users are able to generate predictive maps for specific dates, for single species, and can change the species weightings. This tool gives users the ability to explore how species are responding to changing ocean conditions, and how that can influence the EcoCast Product.

Run Analyses »

### https://coastwatch.pfeg.noaa.gov/ecocast/




# **Fisheries and Climate Toolkit** Supporting climate-ready, resilient and sustainable fisheries

https://fisheriesclimatetoolkit.sdsu.edu/

Becca Lewison (SDSU) and Cam Braun (WHOI)



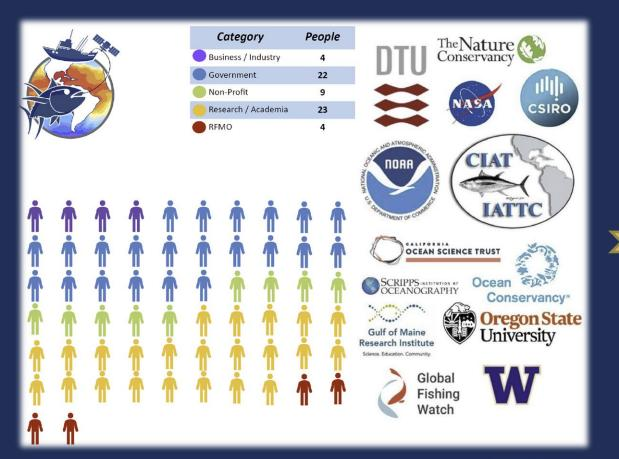








# **Stakeholder engagement and communication**



Accessible, online products

## Relevant/timely data viz

Build and expand capacity



### https://fisheriesclimatetoolkit.sdsu.edu/





• **Forecasting species and vessel dynamics** - Identifying factors that influence climate projections of species and vessel dynamics.

• **Tracking magnitude/velocity of change** - How quickly are projected changes likely to occur in species and vessels? How can historical data help us characterize the likely changes across the near and far future?

• Harnessing big data and data pipelines - How can state of the art computational infrastructure and more creative data uses help us improve dynamic modelling?

• **Climate change uncertainty in a fisheries context** - Capturing and communicating climate uncertainty for fisheries stakeholders is **mission critical**. We aim to improve how stakeholders understand and interpret uncertainty





Rebecca Lewison



Camrin Braun



Kathy Mills



Elliott Hazen



Stephanie Brodie



Heather Welch



Nima Farchadi



Andrew Allyn



**Riley Young-Morse** 



Alex Kerney



Dylan Pugh



Nerea Lazama Ochoa



Stephen Bograd

### http://facet.research.gmri.io/

#### ≡ FaCeT Toolkit







Eisherles and Climate Toolkit (FaCeT) is an online platform that uses biological, fisherles, vessel, satellite, and climate model data to visualize and explore how climate change will impact highly migratory marine species and fisherles, bridging the gap between fisherles and climate science to support climate resilient

Figure 1. Both target and non-target species are impacted by climate-driven changes in ocean conditions. Photo credits: E. Savetsky (blue shark), S. Dougherty (swordfish), E. Savetsky (shortfin mako), C. Braun (blue shark).

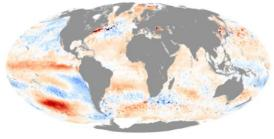
#### Oceans and Climate Change **Riley Young-Morse**

and sustainable fisheries.



Covering more than 70% of Earth's surface, oceans absorb the majority of atmospheric heat and are disproportionately affected by climate change. This absorption process has led to a changing ocean as evidenced by increasing temperatures across the world's oceans. One of the key ways we measure climate change in the ocean is using temperature anomalies, large shifts in temperature relative to a reference period. Anomalies identify ocean areas where temperatures have deviated from historical baselines.





Dylan Pugh

Figure 2. Global ocean temperatures, where red areas indicate anomalously warm and blue areas are anomalously cool.



**Marine Heatwaves** 



**NWA Futures** 



### **CCS Futures**

### **Understanding Uncertainty**

#### $\equiv$ FaCeT Toolkit



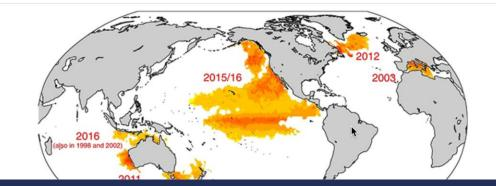
•

Marine Heatwaves

# **MARINE HEATWAVES** Shifts in fishing grounds caused by extreme warming events

Marine heatwaves (MHWs) are one aspect of climate change that are already having a significant impact on fisheries. MHWs are short-term extreme warming events, typically reported as deviations or anomalies from average temperatures (Figure 1). MHWs occur globally and are linked to disruptive ecological and economic changes.





### (Farchadi et al., in review)

### $\equiv$ FaCeT Toolkit



http://facet.research.gmri.io

•

CCS Futures

# CCS FUTURES

The future of highly migratory species in the California Current System

The California Current System (CCS) is a dynamic and productive ecosystem and a global hotspot for marine species like sea turtles, sharks, and marine mammals. The CCS also provides important habitat for many commercially-important highly migratory species such as swordfish and tunas. Changing oceanographic conditions in the CCS are likely to have substantial ecological and economic impacts.





### (Lezama Ochoa et al., in review)

### $\equiv$ FaCeT Toolkit



# NWA FUTURES The future of highly migratory species in the Northwest Atlantic



The NorthWest Atlantic (NWA) is a dynamic and productive ecosystem and a global hotspot for marine species like sea turtles, sharks, and marine mammals. The NWA also provides important habitat for many commercially-important highly migratory species such as swordfish and tunas. Changing oceanographic conditions in the NWA are likely to have substantial ecological and economic impacts.



### FaCeT Toolkit






Andrew Allyn

# UNDERSTANDING UNCERTAINTY

Factors that influence model uncertainty and how to address it

One of the biggest challenges to understanding, projecting, and managing the impact of climate change on fisheries is accounting for and communicating uncertainty. We use uncertainty to measure our confidence in the validity of a finding based on the type, amount, quality, consistency and agreement of evidence (sensu IPCC, 2006).


Uncertainty in climate projections is not something to fix or solve - uncertainty is inherent to our understanding of ocean systems and their response to climate change. Yet, different approaches and perspectives provide insight and information into the factors that influence uncertainty and how to account for it so that proactive approaches to climate readiness and resilience can be developed.

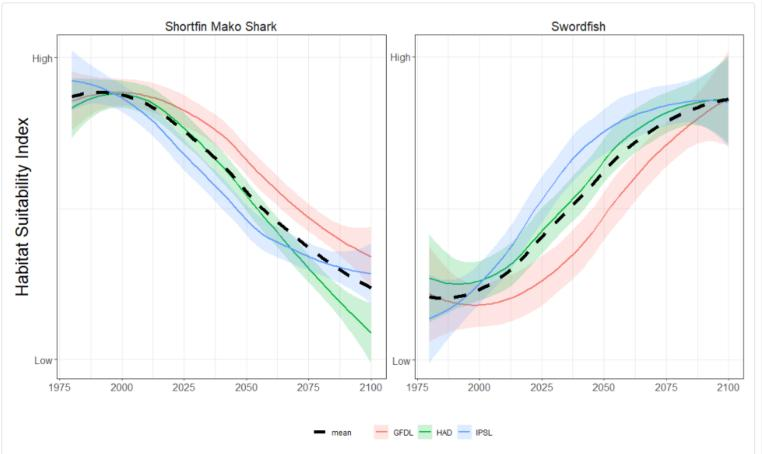


- Differences among global climate models
  - Imperfect ocean sampling
    - Extrapolating to novel ocean conditions

### **Differences among global climate models**

### $\equiv$ FaCeT Toolkit




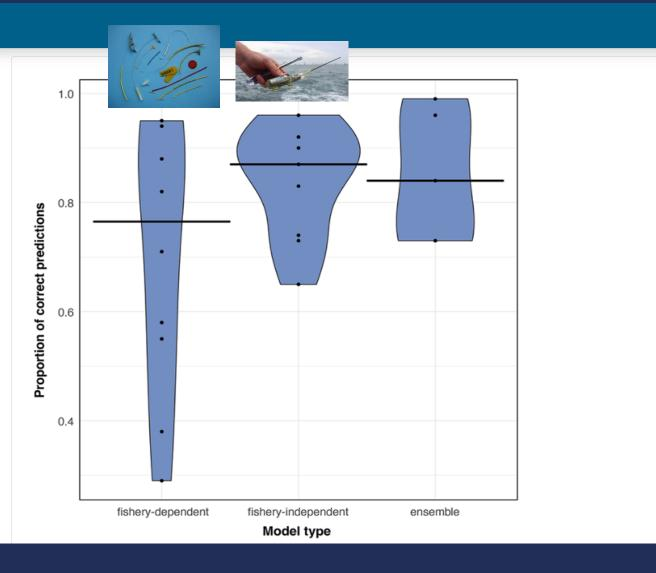


(Brodie et al. 2022) (Lezama Ochoa et al., in review)

### **Uncertainty from imperfect ocean sampling**







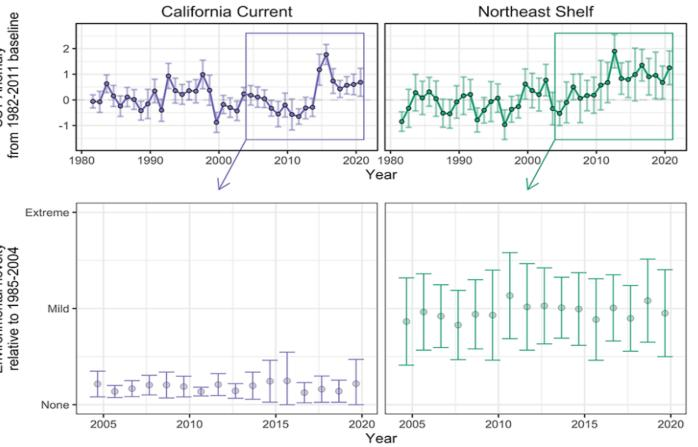
(Braun et al., in revision)

0

### **Extrapolating to novel ocean conditions**

### $\equiv$ FaCeT Toolkit



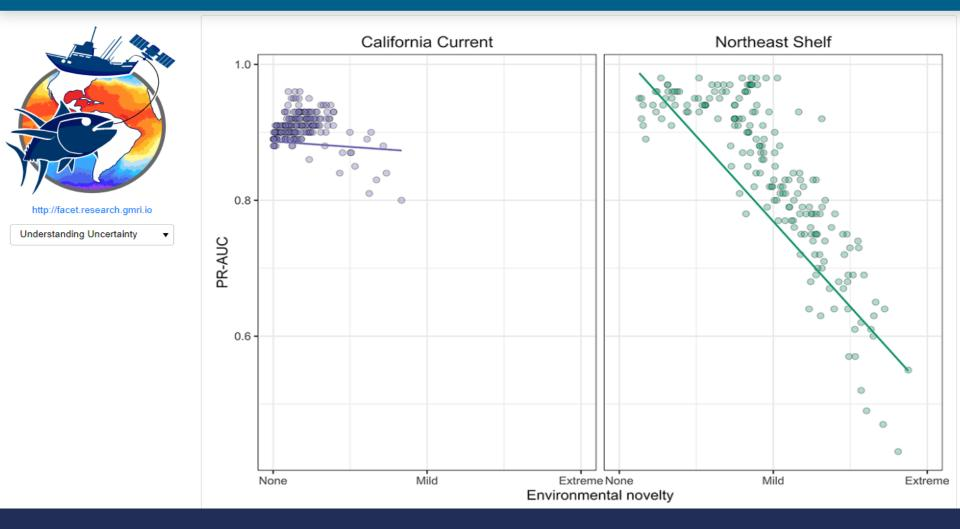


(Allyn et al., in review)

### **Extrapolating to novel ocean conditions**

### $\equiv$ FaCeT Toolkit

0



(Allyn et al., in review)



# Next steps

### **Implementation**





### **Expanding distribution**



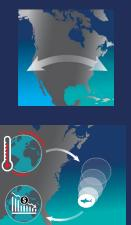
COVERAGE CEOS Ocean Variables Enabling Research & Applications for GEO





id: 100001 - Longline Jun 15, 1950 - Dec 15, 20 Effort purse seine fishery id: 100001 - Purse seine

## **New Applications**







## **Fisheries and Climate Toolkit** Supporting climate-ready, resilient and sustainable fisheries

https://fisheriesclimatetoolkit.sdsu.edu/









