


Crack GSFC ASAS team, Ned Horning at controls, Rich Irish behind him - IFC2 1987




Aboard C130 flight - Wayne Dulaney below (formerly UMD - now USDS BARC). Doing my best to stay close to one of the only windows!



View of the Konza Prairie from the C130 port hole



BOREAL ECOSYSTEM - ATMOSPHERE STUDY



Hiking into NSA OBS with Richard Cuenca I recall the major effort afterwards, killing all the mosquitos after getting in the car to head back



Richard was quite proud of how much dirtier his car was compared to mine



Dave Herring (GSFC - now NOAA) at Pisew Falls, South of Thompson, NSA Summer 1996



Amy Hodkinson (GSFC) biking out of OA in SSA - Fall 1996




BOREAS SSA Ops Center Fall 1996 Spahgetti dinner



Forrest Hall, Keith Kaminsky, Don Rinker, Piers Sellers, Amy Ruck, Paula Pacholek, someone from OBS?



Waskesiu Sunset Fall 1996



Handwritten memo from PJS to Don Strebel circa 1991/92??

Boundary layer cloud dimensions

Glenoale Temp. + S/R Reflietance . To Don S fre Puis

Bunday lage chand dimerson

Den, the fight over MODES greated resilution continues, with the tess might position being that I kn is OK and most scientists planting to 250 m At Am point we need to proce that devise (Little was) that boundary layer clouds can really seen you if you look at Iku resolution Do we have a SNOT may , or a Landsot invoye with Q-pop a it Could'it be degeaded to the 250 in and kn resolution 13 of 0.7157 Bloth by Bloth by cloud us Uncloud. cc coj regularly spaced.

P.L. I will pursue another tack on typical cloud size inte Ed El 262-1944

sizes with Ed El